

Local Agency Formation Commission of Napa County Subdivision of the State of California

1754 Second Street, Suite C Napa, California 94559 Phone: (707) 259-8645 www.napa.lafco.ca.gov

We Manage Local Government Boundaries, Evaluate Municipal Services, and Protect Agriculture

Agenda Item 5d (Consent/Information)

TO: Local Agency Formation Commission

PREPARED BY: Stephanie Pratt, Clerk/Jr. Analyst SP

MEETING DATE: February 5, 2024

SUBJECT: Current and Future Proposals

SUMMARY

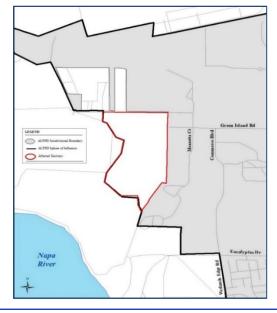
This is a consent item for information purposes only. Accordingly, if interested, the Commission is invited to pull this item for additional discussion with the concurrence of the Chair. No formal action will be taken as part of this item.

This report summarizes all current and future boundary change proposals. There are currently four active proposals on file and seven anticipated new proposals that are expected to be submitted in the future. A summary follows.

Active Proposals

Green Island Road No. 3 Annexation to ACFPD

The American Canyon Fire Protection District (ACFPD) has adopted a resolution initiating proceedings annexation involving unincorporated parcel located at 1661 Green Island Road (west of the City of American Canyon's boundary), approximately 157.1 acres in size, and identified as Assessor Parcel Number (APN) 058-030-041. Current land uses within the parcel are limited to a commercial vineyard. Annexation would formally recognize ACFPD's longstanding status as the primary fire service provider for the parcel. Annexation to ACFPD would grant no new land use potential. The proposal is on today's agenda as item 6a.



Margie Mohler, Commissioner Councilmember, Town of Yountville

Beth Painter, Commissioner Councilmember, City of Napa

Mariam Aboudamous, Alternate Commissioner Councilmember, City of American Canyon Anne Cottrell, Chair County of Napa Supervisor, 3rd District

Belia Ramos, Commissioner County of Napa Supervisor, 5th District

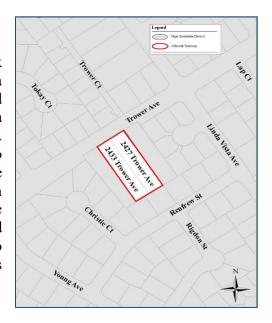
Joelle Gallagher, Alternate Commissioner County of Napa Supervisor, 1st District Kenneth Leary, Vice Chair Representative of the General Public

Eve Kahn, Alternate Commissioner Representative of the General Public

> Brendon Freeman Executive Officer

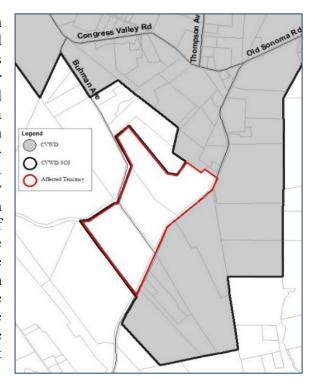
Trower Avenue No. 6 Annexation to NSD

A landowner has submitted an application to annex approximately 1.01 acres of territory to the Napa Sanitation District (NSD). The territory is located at 2427 & 2433 Trower Avenue in the City of Napa and identified as APNs 007-172-019 & -020. Current land uses within the parcels are limited to three existing single-family residences and one proposed residential unit that currently depend on private septic systems for sewage disposal. The purpose of the annexation is to allow existing and future residences within the parcels to connect to NSD's public sewer infrastructure. The proposal is on today's agenda as item 6b.



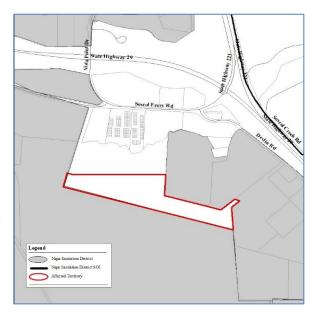
Old Sonoma Road/Buhman Avenue Annexation to CVWD

A landowner previously submitted a proposal to annex three unincorporated parcels totaling approximately 141.5 acres in size to the Congress Valley Water District (CVWD). The parcels are located along the northwestern side of Old Sonoma Road at its intersection with Buhman Avenue and identified as APNs 047-030-005, 047-030-020, and 047-080-001. Current land uses include two single-family residences and commercial vineyards with auxiliary structures and facilities. Two of the parcels already receive water service through grandfathered outside service agreements. Annexation would establish permanent water service to all three parcels. CVWD has requested, and the landowners have agreed, to postpone LAFCO action. There is no current timetable.



Devlin Road No. 6 Annexation to NSD

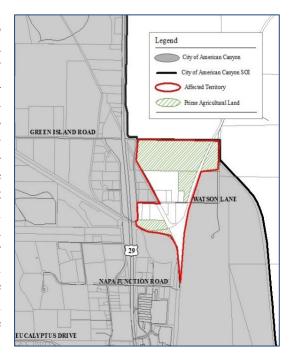
A representative for the landowner of one unincorporated parcel submitted an application to annex the parcel to NSD. The parcel is undeveloped, identified as APN 057-170-024, has no situs address, and is approximately 27.5 acres in size. Annexation to NSD would facilitate the Nova Business Park North project, which will include industrial land uses. The proposal is on hold until CEQA requirements related to the proposed annexation have been satisfied.



Anticipated Proposals

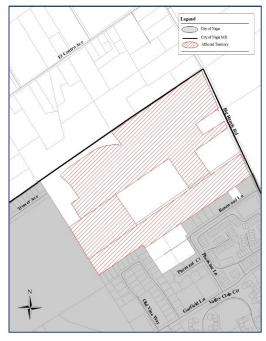
Watson Lane/Paoli Loop Annexation to the City of American Canyon

The City of American Canyon is expected to submit an application to annex 16 parcels and a portion of railroad totaling approximately 77.7 acres of unincorporated territory. The area is located within the City's SOI near Watson Lane and Paoli Loop and identified as APNs 057-120-014, -015, -017, -028, -034, -036, -041, -045, -047, -048, -049, -050, & -051, 057-180-014 & -015, and 059-020-036. The purpose of annexation is to allow development of the area for industrial and residential purposes as well as help facilitate the extension of Newell Drive to South Kelly Road. The City recently certified a Final Environmental Impact Report for the Paoli/Watson Lane Annexation Project. It is anticipated a proposal for annexation will be submitted in the foreseeable future.



Big Ranch Road/Trower Avenue Annexation to the City of Napa

A landowner has submitted a preliminary application to the City of Napa for the annexation of three unincorporated parcels totaling approximately 46 acres. The parcels are located within the City's SOI near Big Ranch Road and Trower Avenue and identified as APNs 038-240-005, -014, & -022. Annexation to the City would allow the parcels to be developed consistent with the City's adopted Big Ranch Road Specific Plan. Annexation to NSD will also be recommended consistent with LAFCO policies. The preliminary application is under review by the City and considered incomplete at this time. Notably, the annexation as proposed can't be approved due to a statutory provision that prohibits the creation of new, entirely surrounded islands. It is anticipated a proposal for annexation will be submitted to LAFCO in



the foreseeable future, but there is no specific timetable.

NCRCD Donut Hole Annexation

Staff from the Napa County Resource Conservation District (NCRCD) has inquired about annexation of approximately 1,300 acres of incorporated territory located in the City of Napa. This area comprises the only remaining territory located within NCRCD's SOI but outside its jurisdictional boundary and is commonly referred to as a "donut hole". The purpose of annexation would be to allow NCRCD to expand its service programs and hold public meetings within the affected territory; activities that are currently prohibited within the area. In February 2020, the Commission approved a request for a waiver of LAFCO's proposal processing fees. The Commission recently completed a Municipal Service Review for NCRCD that includes a

Lake County

Tola County

Sonona County

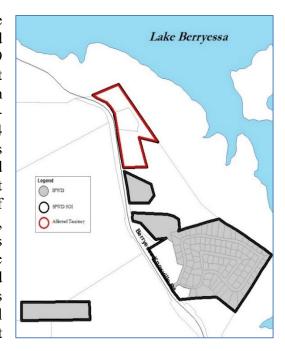
January

recommendation for the District to annex the donut hole. It is anticipated a proposal for annexation will be submitted in the foreseeable future, but there is no specific timetable.

¹ See California Government Code §56744.

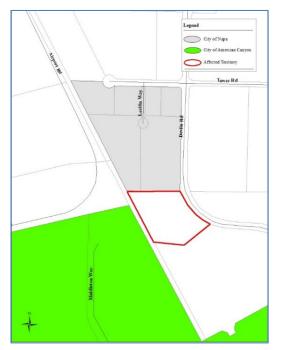
7140 & 7150 Berryessa-Knoxville Road Annexation to SFWD

A landowner has inquired about annexation of one entire unincorporated parcel and a portion of a second unincorporated parcel totaling approximately 7.9 acres in size to the Spanish Flat Water District (SFWD). The parcels were added to SFWD's SOI in 2021, are located at 7140 and 7150 Berryessa-Knoxville Road, and identified as APNs 019-280-004 (entire) and 019-280-006 (portion). Current land uses within the parcels include a commercial boat and recreational vehicle storage facility (Lakeview Boat Storage), approximately 6,000 square feet of enclosed storage structures, an administrative office, and a detached single-family residence. The parcels are currently dependent on private water and septic systems to support existing uses. Annexation would facilitate the connection of existing uses to SFWD's water and sewer services. It is anticipated a proposal for annexation will be submitted in the future, but there is no current timetable.



Materials Diversion Facility Annexation to the City of Napa

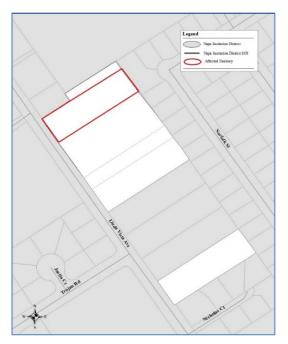
Staff from the City of Napa has inquired about annexation of approximately 2.9 acres of unincorporated territory comprising a portion of a parcel owned by the Napa-Vallejo Waste Management Authority. The APN of the entire parcel is 057-090-060. A property sale and a lot line adjustment are planned to create new parcels. The purpose of the property acquisition and future annexation is to expand the City's existing materials diversion facility operations. property is located outside the City of Napa's SOI near the City of American Canyon. Annexation to the City of Napa is allowed given the property is owned by the City and soon will be used by the City for municipal purposes.² It is anticipated a proposal for annexation will be submitted in the future, but there is no current timetable.



² See California Government Code §56742.

3776 Linda Vista Avenue Annexation to NSD

A landowner has inquired about annexation of one incorporated parcel to NSD. The parcel is located at 3776 Linda Vista Avenue in the City of Napa, approximately 0.8 acres in size, and identified as APN 007-231-007. Current land uses within the parcel are limited to one singlefamily residence that currently depends on a private onsite septic system for sewage disposal. Annexation would facilitate the connection of the existing residence to NSD's public sewer infrastructure. Staff will pursue expanding the annexation boundary to include additional parcels that are contiguous and also outside NSD's boundary. It is anticipated a proposal for annexation will be submitted in the future, but there is no current timetable.



Wastewater Treatment Plant Annexation to NBRID

Staff from the Napa Berryessa Resort Improvement District (NBRID) has inquired about annexation of two unincorporated parcels totaling approximately 101 acres in size that serve as the location of the District's wastewater treatment plant facilities. The parcels were recently added to NBRID's SOI, are owned by NBRID, and are identified as APNs 019-220-028 & -038. Annexation would be for purposes of reducing NBRID's annual property tax burden. It is anticipated a proposal for annexation will be submitted in the future, but there is no current timetable.

