

We Manage Local Government Boundaries, Evaluate Municipal Services, and Protect Agriculture

Agenda Item 5k (Consent/Information)

TO:	Local Agency Formation Commission
PREPARED BY:	Brendon Freeman, Executive Officer $\mathcal{B} \not \!$
MEETING DATE:	June 6, 2022
SUBJECT:	Current and Future Proposals

SUMMARY

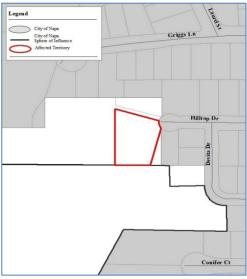
This is a consent item for information purposes only. Accordingly, if interested, the Commission is invited to pull this item for additional discussion with the concurrence of the Chair. No formal action will be taken as part of this item.

This report summarizes all current and future boundary change proposals. There are currently two active proposals on file and eight anticipated new proposals that are expected to be submitted in the future. A summary follows.

Active Proposals

Hilltop Drive Reorganization: Annexation to the City of Napa and detachment from County Service Area No. 4

The landowner 2991 Hilltop Drive submitted a proposal for concurrent annexation to the City of Napa and detachment from County Service Area (CSA) No. 4. The affected territory includes one unincorporated parcel identified as Assessor Parcel Number 043-020-008 and is approximately 0.6 acres in size. The parcel is already within NSD's jurisdictional boundary and connected to NSD's public sewer infrastructure. The proposal is included on today's agenda as item 7a.



Margie Mohler, Chair Councilmember, Town of Yountville

Mariam Aboudamous, Commissioner Councilmember, City of American Canyon

Beth Painter, Alternate Commissioner Councilmember, City of Napa Brad Wagenknecht, Vice Chair County of Napa Supervisor, 1st District

Diane Dillon, Commissioner County of Napa Supervisor, 3rd District

Ryan Gregory, Alternate Commissioner County of Napa Supervisor, 2nd District Kenneth Leary, Commissioner Representative of the General Public

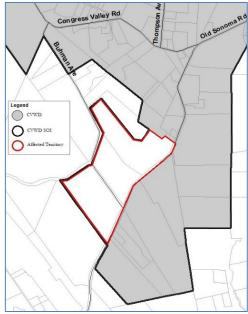
Eve Kahn, Alternate Commissioner Representative of the General Public

> Brendon Freeman Executive Officer

Current and Future Proposals June 6, 2022 Page 2 of 6

Old Sonoma Road/Buhman Avenue Annexation to the Congress Valley Water District (CVWD)

A landowner previously submitted a proposal to annex three unincorporated parcels along with the adjacent portion of public right-of-way totaling approximately 141.5 acres in size to CVWD. The parcels are located along the northwestern side of Old Sonoma Road at its intersection with Buhman Avenue and identified as Assessor Parcel Numbers 047-030-005, 047-030-020, and 047-080-001. Current land uses include two single-family residences and commercial vineyards with auxiliary structures and facilities. Two of the parcels already receive water service through outside grandfathered service agreements. Annexation would establish permanent water service to all three parcels. CVWD has requested, and the landowners have agreed, to postpone any LAFCO action until CVWD's water supply

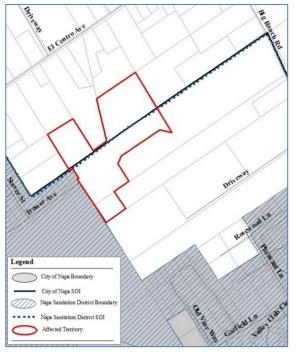


contract with the City of Napa, which expires on June 30, 2022, is extended.

Anticipated Proposals

Vintage High School Farm Sphere of Influence Amendment and Annexation to NSD

The Napa Valley Unified School District (NVUSD) has inquired about an SOI amendment and annexation of approximately 12.8 acres of unincorporated territory involving NSD. The territory is contiguous to the City of Napa near the eastern terminus of Trower Avenue and identified as Assessor Parcel Number 038-240-020. The parcel is currently undeveloped and designated for residential land use under the County of Napa General Plan. The purpose of the SOI amendment and annexation is to facilitate the planned relocation of NVUSD's educational farm near Vintage High School. In February 2020, without taking formal action, the Commission signaled to NVUSD а willingness to waive its local policy requiring concurrent annexation to the City

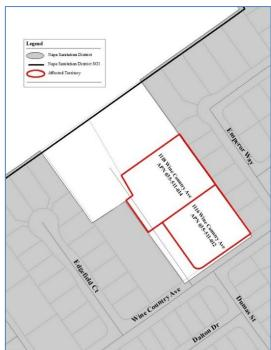


of Napa. It is anticipated a proposal for annexation may be submitted in the near future.

Current and Future Proposals June 6, 2022 Page 3 of 6

1118 Wine Country Avenue Annexation to the Napa Sanitation District (NSD)

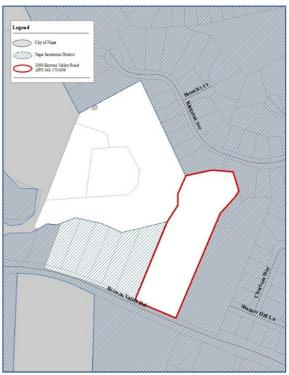
The Commission previously approved an outside sewer service agreement involving NSD and one single-family residence located at 1118 Wine Country Avenue and identified as Assessor Parcel Number 035-511-014. The Commission's approval included a condition requiring the landowner to annex the parcel to NSD. The landowner also owns the adjacent parcel located at 1116 Wine Country Avenue and identified as Assessor Parcel Number 035-511-012, which is also outside NSD's boundary. The two parcels are within the City of Napa and total approximately 2.5 acres in size. Annexation could potentially facilitate the further development of the parcel to include up to 15 residential lots based on the City's General Plan land use designations. However, the landowner has indicated no interest in pursuing development in the



foreseeable future. A proposal is expected to be submitted in the near future.

3090 Browns Valley Road Annexation to the City of Napa and NSD

The City of Napa is expected to adopt a resolution of application to initiate the annexation of, at a minimum, one unincorporated parcel located at 3090 Browns Valley Road. Land use within the parcel is limited to one single-family residence. The parcel is approximately 3.77 acres in size, identified as Assessor Parcel Number 041-170-009, and located within an unincorporated island referred to as "Browns Valley/Kingston". The proposal will involve annexation to the City. annexation to NSD, and detachment from County Service Area (CSA) No. 4. The City has invited other landowners within the island to join the annexation. The underlying purpose of annexation of 3090 Browns Valley Road is to facilitate a planned subdivision totaling 12 singlefamily residences consistent with the City's

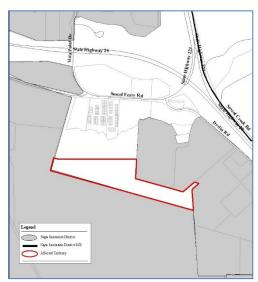


prezoning assignments. The proposal is expected to be submitted in the near future.

Current and Future Proposals June 6, 2022 Page 4 of 6

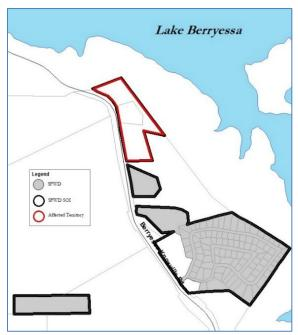
Nova Business Park North Annexation to NSD

A landowner has inquired about annexation of one unincorporated parcel totaling approximately 27.5 acres in size to NSD. The parcel is identified as Assessor Parcel Number 057-170-010 and has no situs address. The parcel is currently undeveloped. Annexation to NSD would facilitate the Nova Business Park North project, which will include industrial land uses. It is anticipated a proposal for annexation will be submitted in the future, but there is no current timetable.



7140 & 7150 Berryessa-Knoxville Road Annexation to the Spanish Flat Water District (SFWD)

A landowner has inquired about annexation of one entire unincorporated parcel and a portion of a second unincorporated parcel totaling approximately 7.9 acres in size to SFWD. The parcels were recently added to SFWD's sphere of influence (SOI), are located at 7140 and 7150 Berryessa-Knoxville Road, and identified as Assessor Parcel Numbers 019-280-004 (entire) and 019-280-006 (portion). Current land uses within the parcels include a commercial boat and recreational vehicle storage facility (Lakeview Boat Storage), approximately 6,000 square feet of enclosed storage structures, an administrative office, and a detached single-family residence. The parcels are currently dependent on private water and

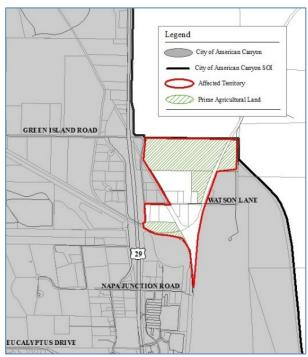


septic systems to support existing uses. Annexation would facilitate the connection of existing uses to SFWD's water and sewer services. It is anticipated a proposal for annexation will be submitted in the future, but there is no current timetable.

Current and Future Proposals June 6, 2022 Page 5 of 6

Watson Lane/Paoli Loop Annexation to the City of American Canyon

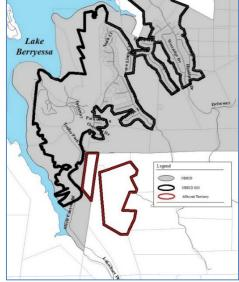
A landowner previously submitted a notice of intent to circulate a petition to annex 16 parcels and a portion of railroad totaling approximately 77.7 acres of unincorporated territory to the City of American Canyon. The area is located within the City's SOI near Watson Lane and Paoli Loop and identified as Assessor Parcel Numbers 057-120-014. -015, -017, -028, -034, -036, -041, -045, -047, -048, -049, -050, & -051, 057-180-014 & -015, and 059-020-036. The area is within the American Canyon Fire Protection District's boundary. The purpose of annexation is to allow development of the area for industrial and residential purposes as well as help facilitate the extension of Newell Drive to South Kelly Road. It is anticipated a



proposal for annexation will be submitted in the future, but there is no current timetable.

Wastewater Treatment Plant Annexation to the Napa Berryessa Resort Improvement District (NBRID)

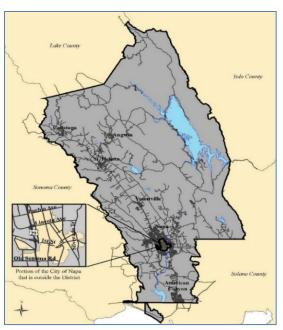
Staff from NBRID has inquired about annexation of two unincorporated parcels totaling approximately 101 acres in size that serve as the location of the District's wastewater treatment plant facilities. The parcels were recently added to NBRID's SOI, are owned by NBRID, and are identified as Assessor Parcel Numbers 019-220-028 and 019-220-038. Annexation would reduce NBRID's annual property tax burden. It is anticipated a proposal for annexation will be submitted in the future, but there is no current timetable.



Current and Future Proposals June 6, 2022 Page 6 of 6

Napa County Resource Conservation District (NCRCD) Annexation

Staff from NCRCD has inquired about annexation of approximately 1,300 acres of incorporated territory located in the City of Napa. This area comprises the only remaining territory located within NCRCD's SOI but outside its jurisdictional boundary. The purpose of annexation would be to allow NCRCD to expand its service programs and hold public meetings within the affected territory; activities that are currently prohibited within the area. In February 2020, the Commission approved a request for a waiver of LAFCO's proposal processing fees. It is anticipated a proposal for annexation will be submitted in the future, but there is no current timetable.



ATTACHMENTS

None