

Local Agency Formation Commission of Napa County Subdivision of the State of California

1030 Seminary Street, Suite B Napa, California 94559 Phone: (707) 259-8645 www.napa.lafco.ca.gov

We Manage Local Government Boundaries, Evaluate Municipal Services, and Protect Agriculture

Agenda Item 7b (Information)

TO: Local Agency Formation Commission

PREPARED BY: Brendon Freeman, Executive Officer

MEETING DATE: December 7, 2020

SUBJECT: Current and Future Proposals

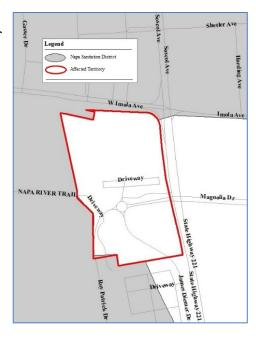
SUMMARY

This item is for information purposes only. This report summarizes all current and future boundary change proposals. There are currently two active proposals on file and six anticipated new proposals expected to be submitted in the foreseeable future. A summary of all active and anticipated proposals follows.

Active Proposals

Magnolia Drive/State Highway 221 Annexation to Napa Sanitation District (NSD)

The Napa Valley College (NVC) has proposed the annexation of approximately 23.0 acres of incorporated territory to NSD. The affected territory comprises one parcel located in the City of Napa at 2277 State Route 221/Napa-Vallejo Highway and is within NSD's sphere of influence (SOI). The affected territory is identified as Assessor Parcel Number 046-450-054. Annexation is intended to facilitate an affordable residential housing project that would serve NVC students. The project proposes a mix of apartments and traditional dorm-style units, study rooms and social gathering spaces, a new vehicle connection and parking lot, new pedestrian connections, and new wastewater and storm water infrastructure. It is anticipated the Commission will consider action on the proposal at its February 1, 2021 meeting.



Margie Mohler, Chair Councilmember, Town of Yountville Vacant Councilmember, City of American Canyon Scott Sedgley, Alternate Commissioner

Councilmember, City of Napa

Diane Dillon, Vice Chair County of Napa Supervisor, 3rd District

Brad Wagenknecht, Commissioner County of Napa Supervisor, 1st District

Ryan Gregory, Alternate Commissioner County of Napa Supervisor, 2nd District Vacant Representative of the General Public

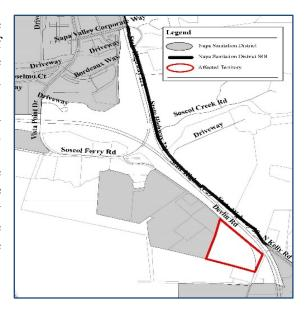
Eve Kahn, Alternate Commissioner Representative of the General Public

Brendon Freeman

Executive Officer

Devlin Road No. 5 Annexation to NSD

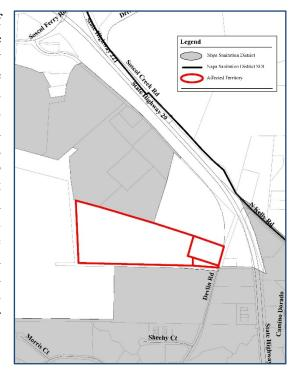
Nova Business Park LLC has proposed the annexation of approximately 24.3 acres of unincorporated territory to NSD. The affected territory comprises one parcel along with the adjacent portion of public right-of-way on Devlin Road. The affected territory is within NSD's SOI and identified as Assessor Parcel Number 057-020-025. Annexation is intended to facilitate the Nova Business Park Subdivision to create 11 total parcels in the Napa Valley Business Park area. It is anticipated the Commission will consider action on the proposal at its February 1, 2021 meeting.



Anticipated Proposals

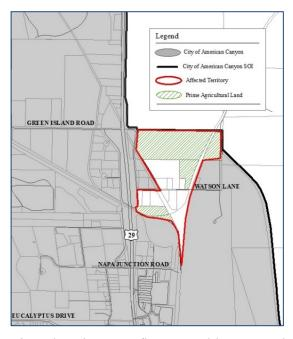
Montalcino Resort No. 2 Annexation to NSD

NSD is expected to adopt a resolution of application in the foreseeable proposing the annexation of approximately 36.1 acres of unincorporated territory to the District. The affected territory comprises three entire parcels located within NSD's SOI and identified as Assessor Parcel Numbers 057-020-006, 057-020-017, and 057-020-018. Annexation is intended to facilitate the Montalcino Resort development project, which is planned for 316 hotel rooms, 20 villas, meeting space, recreational facilities, and food and beverage service consistent with a Final Environmental Impact Report (FEIR) certified in 2000 and a 2020 Addendum to the FEIR. It is anticipated the Commission will consider action on the proposal as early as its April 5, 2021 meeting.



Watson Lane/Paoli Loop Annexation to the City of American Canyon

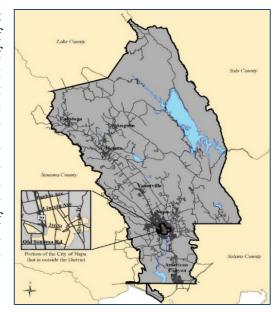
A landowner has submitted a notice of intent to circulate a petition to annex 16 parcels a portion of railroad totaling approximately 77.7 acres of unincorporated territory to the City of American Canyon. The area is located within the City's SOI near Watson Lane and Paoli Loop. The area is also within the American Canyon Fire Protection District's jurisdictional boundary. The parcels are within an unincorporated pocket that is ineligible for the streamlined island annexation proceedings due to the existence of prime agricultural lands on five of the parcels. The purpose of annexation is to allow development of the area for residential purposes. industrial and Annexation would also help facilitate the extension of Newell Drive to South Kelly



Road. Prior to submitting a proposal for annexation, the City must first amend its General Plan, prezone the majority of the area, negotiate a property tax sharing agreement with the County, and address the requirements of CEQA. It is anticipated a proposal for annexation will be submitted within the next eight months.

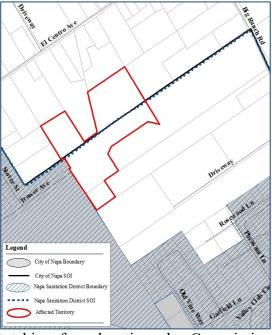
Napa County Resource Conservation District (NCRCD) Annexation

Staff from NCRCD has inquired about annexation of approximately 1,300 acres of incorporated territory located in the City of Napa. This area comprises the only remaining territory located within NCRCD's SOI but outside its jurisdictional boundary. The purpose of annexation would be to allow NCRCD to expand its service programs and hold public meetings within the affected territory; activities that are currently prohibited within the area. In February 2020, the Commission approved a request for a waiver of LAFCO's proposal processing fees. It is anticipated a proposal for annexation will be submitted within the next year.



Vintage High School Farm Sphere of Influence Amendment and Annexation to NSD

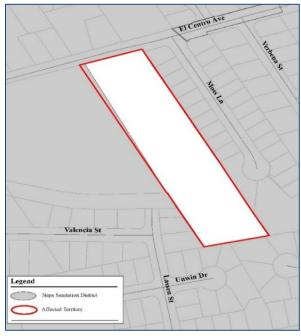
The Napa Valley Unified School District (NVUSD) previously submitted preliminary application for an SOI amendment and annexation of approximately 12.8 acres of territory involving NSD. The affected territory is unincorporated and contiguous to the City of Napa near the eastern terminus of Trower Avenue. The affected territory is currently undeveloped and designated for residential land use under the County of Napa General Plan. The purpose of the SOI amendment annexation is to facilitate NVUSD's planned relocation of the educational farm and retain proximity to Vintage High School. The preliminary application is deemed incomplete until additional information and documents are submitted by NVUSD. It is



important to note in February 2020, without taking formal action, the Commission signaled to NVUSD a willingness to waive its local policy requiring concurrent annexation to the City of Napa. It is anticipated a proposal will be submitted to amend NSD's SOI and annex the subject parcels to NSD within the next year.

El Centro Avenue Annexation to NSD

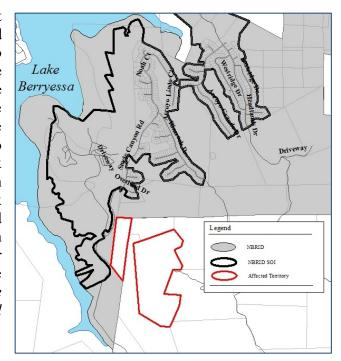
A landowner inquired about annexation of one parcel to NSD. The parcel is located at 1583 El Centro Avenue, in the City of Napa, and in NSD's SOI. Current land uses within the subject parcel include a single-family residence and a planted vineyard. The purpose of annexation would be to facilitate a residential development project under the City's land use authority. Based on parcel size and the City's land use designation, annexation to NSD could potentially facilitate the future development of the subject parcel to include up to 36 total single-family residential units. The City has indicated an environmental impact report will be prepared for the residential development project. It is anticipated a proposal for



annexation will be submitted within the next 18 months.

Wastewater Treatment Plant Annexation to the Napa Berryessa Resort Improvement District (NBRID)

Staff from NBRID has inquired about annexation of the two unincorporated parcels comprising NBRID's two wastewater treatment plants. wastewater treatment plants owned by NBRID and located outside NBRID's SOI and boundary. The purpose of annexation would be to reduce NBRID's annual property tax obligations. The submittal of an application from the District to annex one or both of the parcels is expected to follow the Commission's action on a comprehensive SOI Update for NBRID, which will follow the recently completed Napa Countywide Water and Wastewater Municipal Service Review.



ATTACHMENTS

None