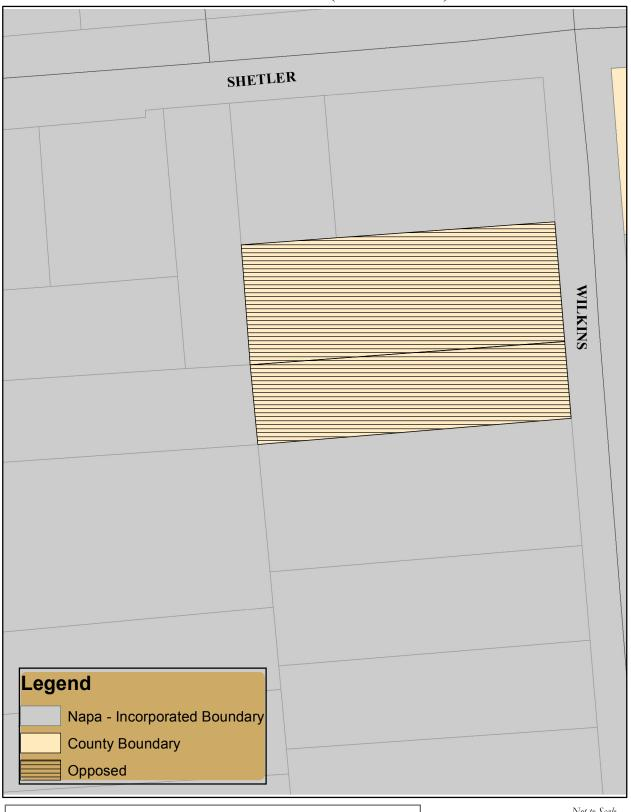

# Shetler / Wilkins (Island No. 11)



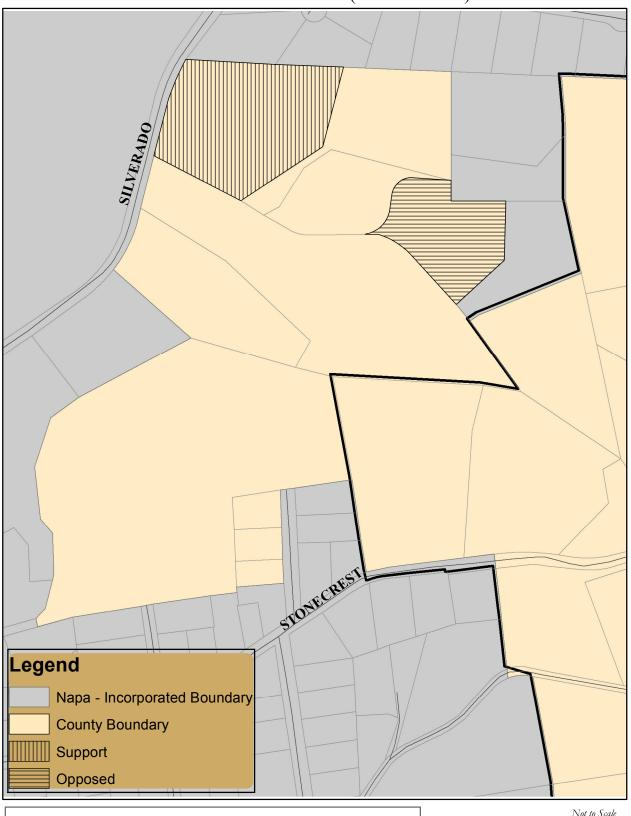





Not to Scale May 24, 2012 Prepared by BF



# Silverado / Stonecrest (Island No. 12)



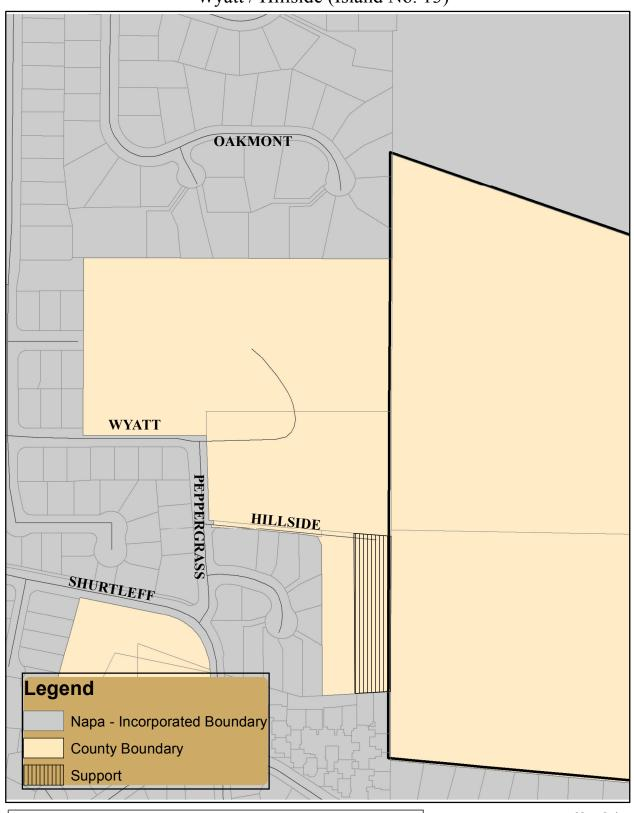




Not to Scale May 24, 2012 Prepared by BF



# Wyatt / Hillside (Island No. 13)



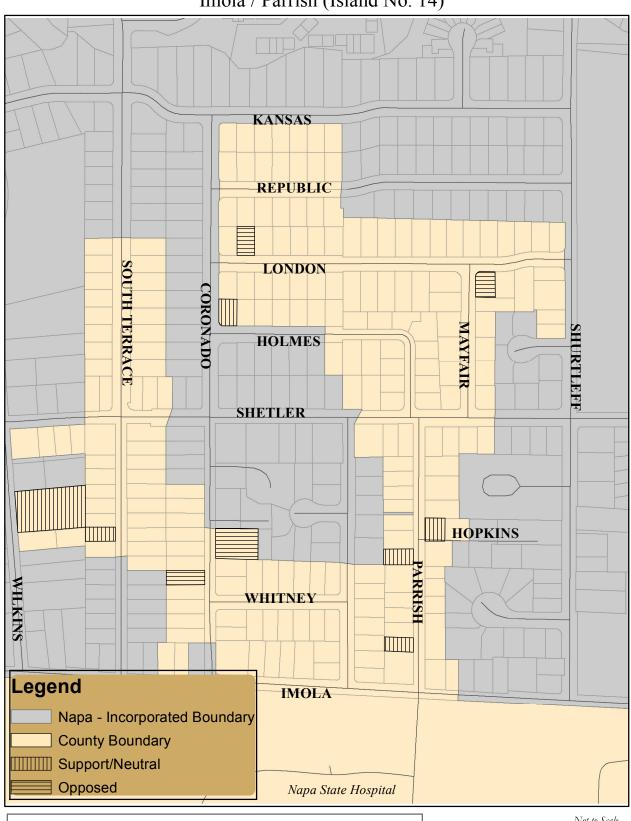
Support Neutral Opposed
2033 Hillside Drive



Not to Scale May 24, 2012 Prepared by BF



### Imola / Parrish (Island No. 14)



### **Support**

2130 Parrish Road 2177 Parrish Road

2199 Parrish Road

2159 S Terrace Road

2138 Wilkins Avenue

### **Neutral**

1102 Holmes Avenue Anonymous (per request)

### **Opposed**

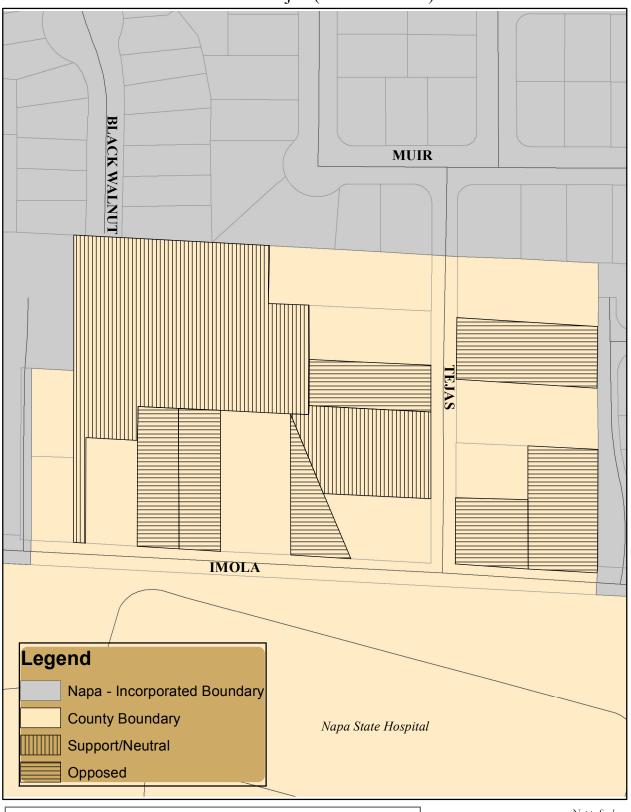
2160 Coronado Avenue 2173 Coronado Avenue 1108 London Way 2130 Mayfair Drive



Not to Scale May 24, 2012 Prepared by BF



## Imola / Tejas (Island No. 15)



Support
2012 Imola Avenue

### **Neutral**

2211 Tejas Avenue

### **Opposed**

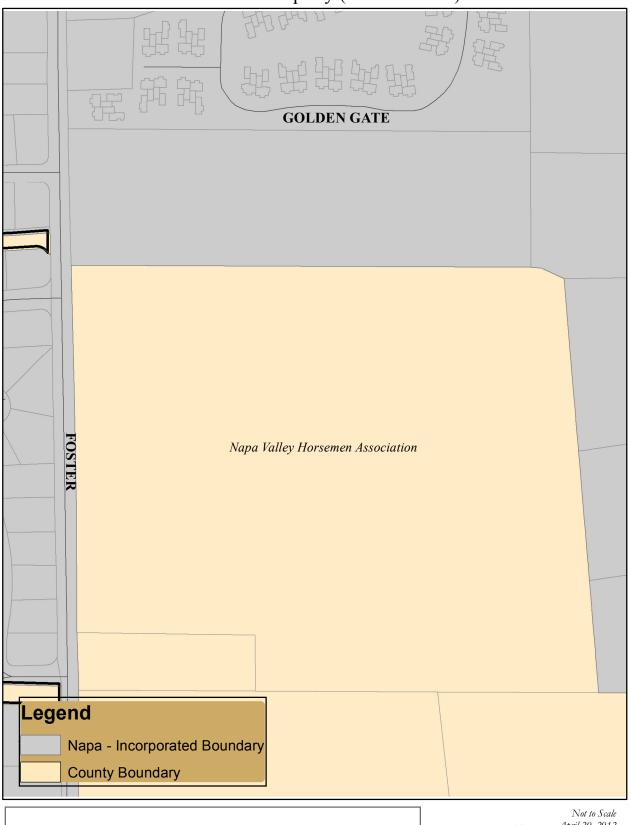
2014 Imola Avenue (A) 2016 Imola Avenue 2022 Imola Avenue 2028 Imola Avenue 2200 Tejas Avenue 2207 Tejas Avenue 2212 Tejas Avenue



Not to Scale June 6, 2012 Prepared by BF



## Horsemen Property (Island No. 16)



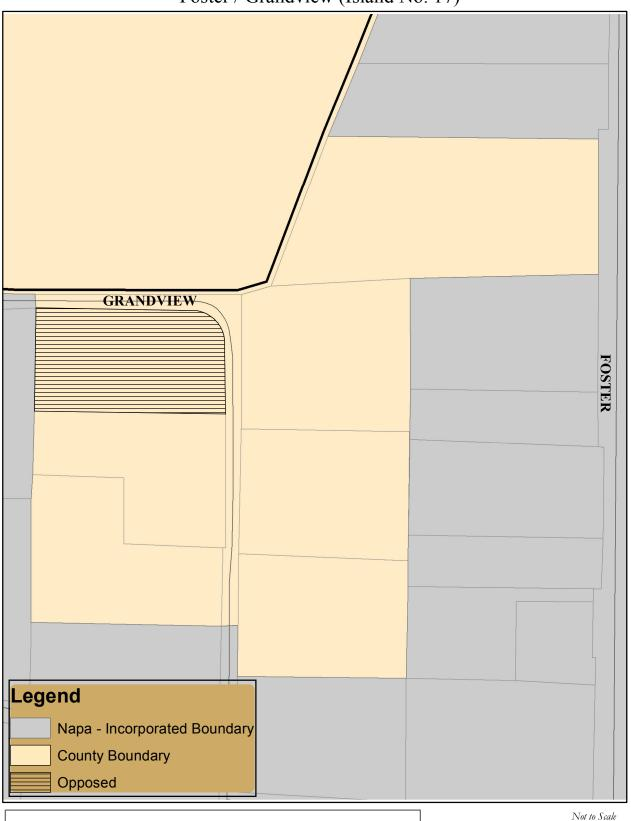
Support Neutral Opposed



Not to Scale April 20, 2012 Prepared by BF



Foster / Grandview (Island No. 17)



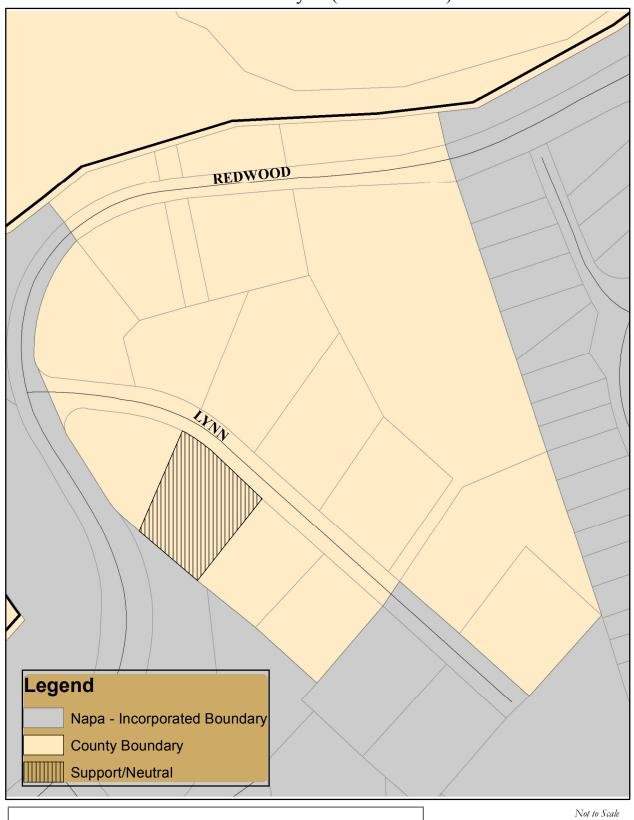





Not to Scale May 24, 2012 Prepared by BF



# Redwood / Lynn (Island No. 18)



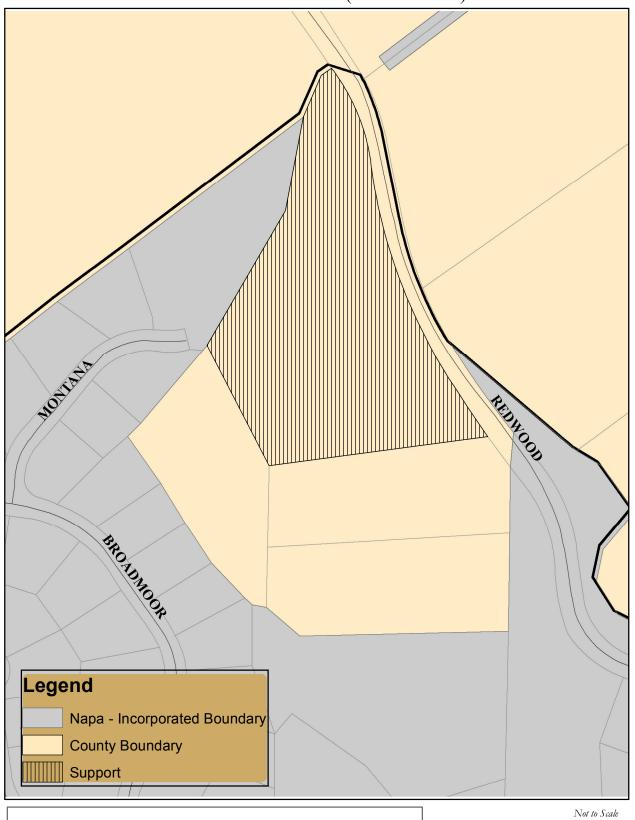




Not to Scale May 24, 2012 Prepared by BF



# Redwood / Montana (Island No. 19)



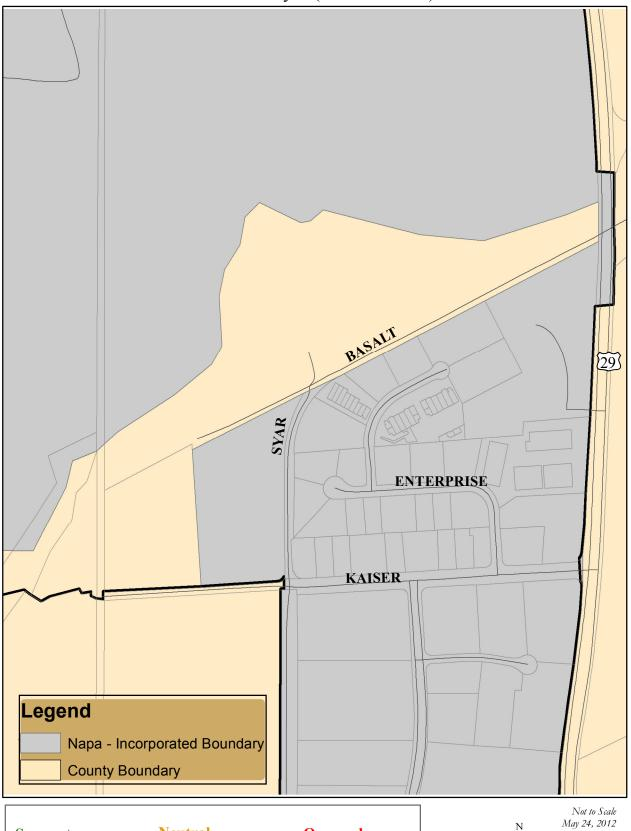
Support Neutral Opposed
3051 Redwood Road



Not to Scale May 24, 2012 Prepared by BF



Kaiser / Syar (Island No. 20)



**Neutral Opposed Support** 



Prepared by BF

