

Local Agency Formation Commission of Napa County Subdivision of the State of California

1030 Seminary Street, Suite B Napa, California 94559 Phone: (707) 259-8645 www.napa.lafco.ca.gov

We Manage Local Government Boundaries, Evaluate Municipal Services, and Protect Agriculture

Agenda Item 7d (Action)

TO: Local Agency Formation Commission

PREPARED BY: Brendon Freeman, Executive Officer $\mathcal{B} \not\vdash$

Dawn Mittleman Longoria, Analyst II DML

MEETING DATE: June 7, 2021

SUBJECT: Proposed Camilla Drive No. 6 Annexation to the Napa Sanitation

District and Associated CEQA Findings

RECOMMENDATION

Adopt the Resolution of the Local Agency Formation Commission of Napa County Making Determinations – Camilla Dr. No. 6 Annexation to the Napa Sanitation District (NSD) making California Environmental Quality Act (CEQA) findings and approving the proposed annexation (Attachment One). Standard conditions are also recommended.

BACKGROUND AND SUMMARY

<u>Applicant:</u> Landowner (petition) <u>Tax Sharing Agreement:</u> Yes – master tax

Proposed Action: Annexation to NSD exchange agreement

APN: 041-121-002 <u>Landowner Consent:</u> 100% Location: 14 Camilla Drive Protest Proceedings: Waived

Area Size: 1.1 acres CEQA: Exempt

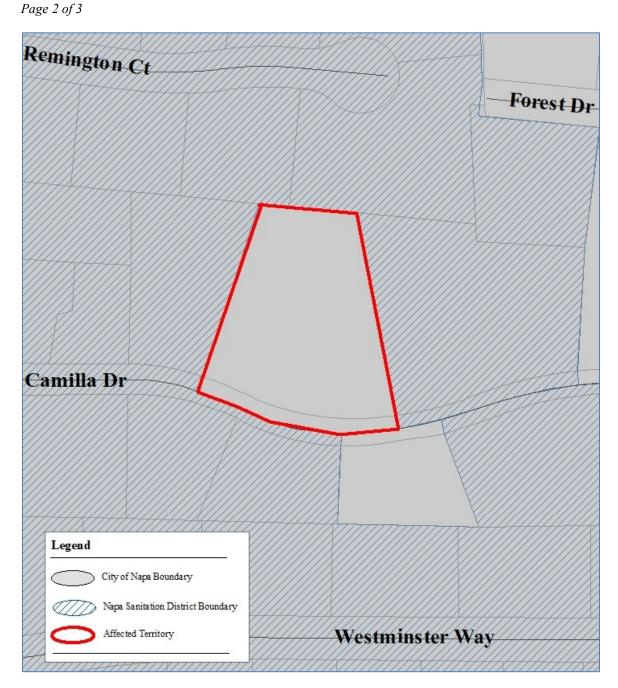
<u>Jurisdiction:</u> City of Napa ("City") <u>Current Land Uses:</u> one single-family Sphere of Influence (SOI) Consistency: residence, zoning could allow one

Yes – NSD additional residence

Policy Consistency: Yes

The proposed action involves a landowner petition for annexation of one incorporated parcel along with the adjacent portion of public right-of-way to NSD. The purpose of the proposal is to allow the existing single-family residence to transition from a private onsite septic system to NSD's public sewer infrastructure. The application materials are included as Attachment Two.

An aerial map of the parcel is included as Attachment Three. A vicinity map of the affected territory showing NSD's jurisdictional boundary and the City's jurisdictional boundary is provided on the following page.



DISCUSSION

Factors for Commission Determinations

See Attachment Four for an evaluation of the mandated factors for Commission determinations.

Property Tax Agreement

California Revenue and Taxation Code Section 99(b)(6) requires the adoption of a property tax exchange agreement by the affected local agencies before LAFCO can consider a change of organization. This statute states jurisdictional changes affecting the service areas or service responsibilities of districts must be accompanied by a property tax exchange agreement, which shall be negotiated by the affected county on behalf of the districts. In 1980, the County of Napa adopted a resolution on behalf of NSD specifying no adjustment in the allocation of property taxes shall result from annexations involving the District. This resolution has been applied to all subsequent annexations involving NSD. In processing this proposal, staff provided notice to the affected agencies that the Commission would again apply this resolution unless otherwise informed. No affected agency responded with any concerns to the approach outlined by staff.

Protest Proceedings

Protest proceedings shall be waived in accordance with G.C. Section 56662(a) given that the affected territory is legally uninhabited (less than 12 registered voters), all landowners have provided their written consent, and no written opposition to a waiver of protest proceedings has been received by any agency.

ENVIRONMENTAL REVIEW

The proposed annexation qualifies for a statutory exemption from further review under CEQA Guidelines Section 15282(k), which exempts the installation of new pipeline as long as the project does not exceed one mile in length. Staff believes this exemption is appropriate given any existing and future residential units within the affected territory would connect to NSD by way of installing a sanitary sewer main and/or laterals from existing sewer main located in Camilla Drive, which will involve less than one total mile of new pipeline.

ATTACHMENTS

- 1) Draft Resolution Approving the Proposal and Making CEQA Findings
- 2) Application Materials
- 3) Aerial Map of Affected Territory
- 4) Factors for Commission Determinations

RESOLUTION NO. ____

RESOLUTION OF THE LOCAL AGENCY FORMATION COMMISSION OF NAPA COUNTY MAKING DETERMINATIONS

CAMILLA DRIVE NO. 6 ANNEXATION TO THE NAPA SANITATION DISTRICT

WHEREAS, an application for a proposed reorganization has been filed with the Local Agency Formation Commission of Napa County, hereinafter referred to as "Commission," pursuant to the Cortese-Knox-Hertzberg Local Government Reorganization Act of 2000; and

- **WHEREAS**, the proposal seeks Commission approval to annex approximately 1.1 acres of incorporated land to the Napa Sanitation District and represents one entire parcel located at 14 Camilla Drive and identified by the County of Napa Assessor's Office as 041-121-002; and
- WHEREAS, the Commission's Executive Officer has reviewed the proposal and prepared a report with recommendations; and
- WHEREAS, the Executive Officer's report and recommendations have been presented to the Commission in the manner provided by law; and
- WHEREAS, the Commission heard and fully considered all the evidence presented at a public meeting held on the proposal on June 7, 2021; and
- WHEREAS, the Commission considered all the factors required by law under Government Code Sections 56668 and 56668.3 as well as adopted local policies and procedures; and
- **WHEREAS**, the Commission finds the proposal consistent with the sphere of influence established for the Napa Sanitation District; and
- WHEREAS, the Commission finds that all owners of land included in said proposal consent to the subject annexation; and

WHEREAS, in accordance with applicable provisions of the California Environmental Quality Act (hereinafter "CEQA"), the Commission considered available exemptions under CEQA, in accordance with Title 14 of the California Code of Regulations (hereinafter "CEQA Guidelines"); and

NOW, THEREFORE, THE COMMISSION DOES HEREBY RESOLVE, DETERMINE, AND ORDER as follows:

- 1. The Factors for Commission Determinations provided in the Executive Officer's written report are hereby incorporated herein by this reference and are adequate.
- 2. The underlying activity, annexation of the affected territory, is exempt from further review pursuant to CEQA Guidelines Section 15282(k), which exempts the installation of new pipeline as long as the project does not exceed one mile in length. The records upon which these findings are made are located at the Commission's administrative office located at 1030 Seminary Street, Suite B, Napa, California 94559.
- 3. The proposal is APPROVED subject to completion of item number 11 below.
- 4. This proposal is assigned the following distinctive short-term designation:

CAMILLA DRIVE NO. 6 ANNEXATION TO THE NAPA SANITATION DISTRICT

- 5. The affected territory is shown on the map and described in the geographic description in the attached Exhibit "A".
- 6. The affected territory so described is uninhabited as defined in California Government Code Section 56046.
- 7. The Napa Sanitation District utilizes the regular assessment roll of the County of Napa.
- 8. The affected territory will be taxed for existing general bonded indebtedness of the Napa Sanitation District.
- 9. The proposal shall be subject to the terms and conditions of the Napa Sanitation District.
- 10. The Commission authorizes conducting authority proceedings to be waived in accordance with California Government Code Section 56662(a).
- 11. Recordation is contingent upon receipt by the Executive Officer of the following:
 - (a) A final map and geographic description of the affected territory determined by the County Surveyor to conform to the requirements of the State Board of Equalization.
 - (b) Written confirmation from the Napa Sanitation District that it is acceptable to record a Certificate of Completion.

- 12. The effective date shall be the date of recordation of the Certificate of Completion. The Certificate of Completion must be recorded within one calendar year unless an extension is requested and approved by the Commission.
- 13. The Commission hereby directs staff to file a Notice of Exemption in compliance with CEQA.

	CEQA.
	regoing resolution was duly and regularly adopted by the Commission at a public meeting 7, 2021, after a motion by Commissioner, seconded by Commissione, by the following vote:
AYES:	Commissioners
NOES:	Commissioners
ABSENT:	Commissioners
ABSTAIN:	Diane Dillon
ATTEST:	Brendon Freeman Executive Officer
Recorded by:	Kathy Mabry Commission Secretary

Exhibit A

Camilla Drive No. 6

Annexation to the Napa Sanitation District

Geographic Description

All that certain real property situated in the Napa Rancho, City of Napa, State of California, described as follows:

Commencing at the northwest corner of the existing Camilla Drive No. 4 Annexation to the Napa Sanitation District recorded on April 4, 2006 as document 2006-0011556 in the Official Records County of Napa, said point being the true **Point of Beginning**. From the point of beginning:

Course I:

Thence, \$11°18'E, 283.31 feet along said west line of the Camilla Drive No. 4 Annexation to the Napa Sanitation District to a point at the center of the Camilla Drive right of way;

Course 2:

Thence, leaving said west line along said right of way along a curve concave northerly with a radius of 350 feet, an arc length of 220.16' through a central angle of 36°2';

Course 3:

Thence, continuing along said right of way centerline along a reverse curve concave southerly with a radius of 325 feet, an arc length of 48.63 feet through a central angle of 8°34';

Course 4:

Thence, leaving said right of way centerline N16°20'E, 259.24 feet;

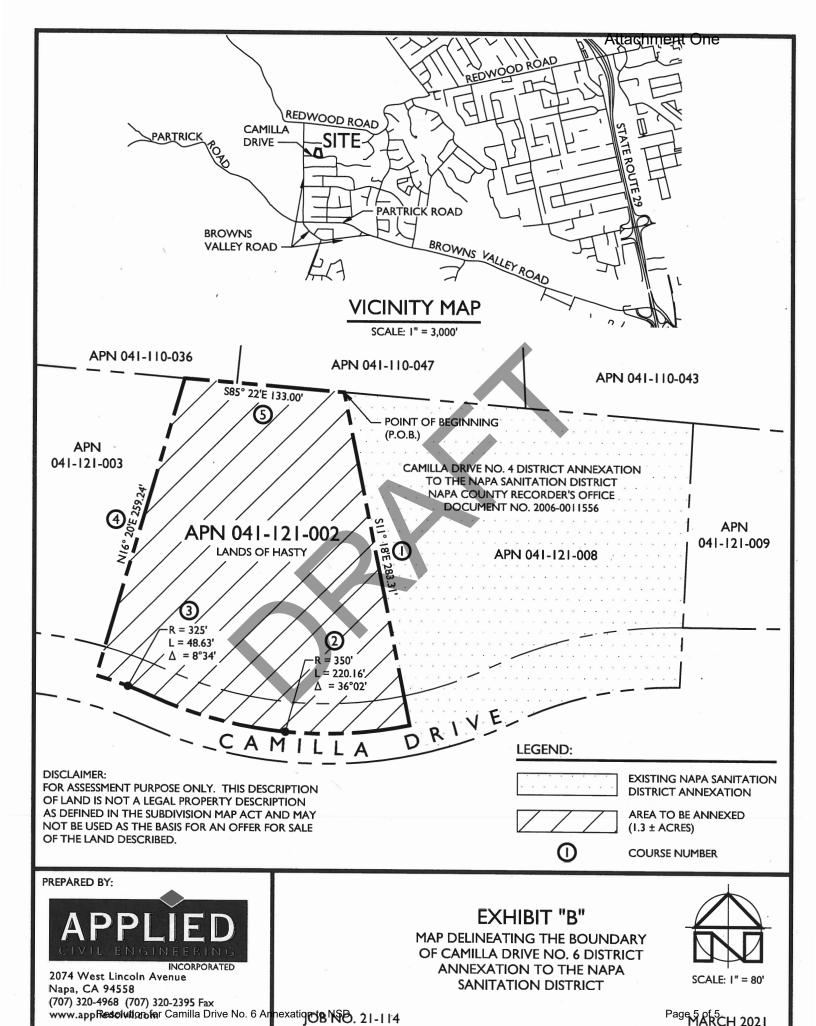
Course 5:

Thence, S85°22'E, 133.00 feet to the Point of Beginning,

Containing 1.3 acres of land more or less

Disclaimer:

For assessment purposes only. This description of land is not a legal property description as defined in the Subdivision Map Act and may not be used as the basis for an offer for sale of the land described.



Page 5 of 5 MARCH 2021

FORM B

Date Filed:	3/25/2021
Proposal Name:	BF

PETITION FOR PROPOSAL

For Filing with the Local Agency Formation Commission of Napa County

A proposal for a change of organization made by a landowner or registered voter shall be initiated by petition. The petition shall state the nature of the proposal and all associated proposed changes of organization. It shall also state the reason for the proposal and enumerate and include supporting information as required under Government Code Section 56700. The petition must be submitted to the Executive Officer for filing within 60 days after the last signature is affixed. Applicants are encouraged to use this form.

Nature of Proposal and All Associated	Changes of Organization	on:			
This proposal includes the annexation of one parcel of land located at 14 Camilla Drive, Napa into					
the Napa Sanitation District.					
Description of Boundaries of Affected	Territory Accompanied	l by Map:			
Please see attached geographic descriptio	n and map.				
Reason for Proposal and Any Proposed Conditions:					
This annexation is being completed to allow the subject property to connect to the Napa Sanitation					
District sewer services.					
Type of Petition:	Landow ner	Registered Voter			
Sphere of Influence Consistency:	Yes	No			

If Landowner Petition, Complete the Following:					
1) Name:	Steve Hasty				
Mailing Address:	14 Camilla Drive, N				

1	I (WILLO.	
	Mailing Address:	14 Camilla Drive, Napa, CA 94558
	Assessor Parcel:	041-121-002-000
	Signature:	Date: 3/24/24
2)	Name:	
	Mailing Address:	
	Assessor Parcel:	
	Signature:	Date:
3)	Name:	
	Mailing Address:	
	Assessor Parcel:	
	Signature:	Date:
If Re	gistered Voter Petit	tion, Complete the Following:
1)	Name:	
	Mailing Address:	·
	Resident Address:	j -
	Signature:	Date:
2)	Name:	5
	Mailing Address:	
	Resident Address:	,
	Signature:	Date:
3)	Name:	•
	Mailing Address:	
	Resident Address:	
	Signature:	Date:

FORM D

ent Two
3/25/2021
BF

PROPOSAL APPLICATION Change of Organization/Reorganization

FEICANT	INFORMA	ION			
Name:	Steve I	Hasty			
	Contact Pe	erson		Agency/Busi	ness (If Applicable)
Address:	14 Can	nilla Driv	е	Napa	94558
	Street Nur	nber	Street Name	City	Zip Code
Contact:	(707) 25	57-3482	(707) 257-3483	steve@nob	lehousedev.cor
	Phone Nu	mber	Facsimile Number	E-Mail Addre	ess
	-	Local Ag	ency Registe	red Voter I	andowner
PROPOSAL D	DESCRIPTION	ON			
Affected Ag	anaias:	Napa Sar	nitation District 15	15 Soscol Ferry Road	d, Napa, CA 9455
Anecteu Ag	encies.	Name	2	Address	
		Name		Address	
		Name		Address	
				Use Additi	onal Sheets as Needed
	•	Annexation	Detachment	City Incorporation	District Formation
		•	City/District Merger	Service Activation (District Only)	Service Divestitur (District Only)
Purpose Sta	tement:	The pur	pose of this proj	ect is to annex on	e lot located a
(Specific)		14 Cam	nilla Drive, Napa	into the Napa Sa	nitation Distric
		to allow	the parcel to co	onnect to the Na	pa Sanitation
		District	sewer service s	system.	
	Name: Address: Contact: Applicant T (Check One) PROPOSAL I Affected Ag Proposal Tyj (Check as Ne)	Name: Steve I Contact Per Address: 14 Can Street Num (707) 28 Phone Num Applicant Type: (Check One) PROPOSAL DESCRIPTION Affected Agencies: Proposal Type: (Check as Needed)	Address: Contact: Contact Person At Camilla Driv Street Number Contact: Contact: Contact Person At Camilla Driv Street Number Contact: Contact: Contact Person At Camilla Driv Street Number Contact: Contact: Contact: Contact: Contact Person At Camilla Driv Street Number Contact: Contact: Contact: Contact: Contact: Contact: Contact: Contact: Contact: Applicant Type: Contact: Contact: Contact: Contact: Applicant Type: Contact: Name Name Name Name City/District Dissolution The pure Contact: Contact:	Name: Steve Hasty Contact Person 14 Camilla Drive Street Number Street Name (707) 257-3482 (707) 257-3483 Phone Number Facsimile Number Applicant Type: Check One) Contact: Napa Sanitation District Name Name Proposal Type: Check as Needed) Proposal Type: Check as Needed) Annexation Detachment City/District Dissolution City/District Dissolution Purpose Statement: (Specific) The purpose of this project of allow the parcel to contact to allow the parcel to contact the c	Name: Steve Hasty Contact Person Agency/Busi Napa Street Number Street Name City Contact: (707) 257-3482 (707) 257-3483 steve@nob Phone Number Facsimile Number E-Mail Address Registered Voter I ROPOSAL DESCRIPTION Affected Agencies: Name Address Name Address Name Address Proposal Type: (Check as Needed) Annexation Detachment City/District Dissolution Detachment City/District City/District Merger Service Activation (District Only) Purpose Statement: The purpose of this project is to annex on

III. GENERAL INFORMATION

A.	A. Location:		Location:		14 Cam	14 Camilia Drive, Napa 041-121-002-000		1.1 +/-
			Street Addr	ress	Assessor Pa	arcel Number	Acres	
			Street Addr	ess	Assessor Pa	arcel Number	Acres	
			Street Addr	ess	Assessor Pa	arcel Number	Acres	
			Street Addr	ress	Assessor Pa	arcel Number	Acres	
			,			Location Size	n	
B.	Lando	wners:						
	(1)	Assessor Parcell	Number:	041-121-00	2 -000 Name:	Steve Hasty		
		Mailing Address:	:	14 Camil	la Drive, Na	pa, CA 94558		
		Phone Number:		(707) 257-	-3482 _{E-mail:}	steve@nobelhouse	edev.com	
	(2)	Assessor Parcell	Number:		Name:			
		Mailing Address	:					
		Phone Number:			E-mail:			
	(3)	Assessor Parcell	Number:		Name:			
		Mailing Address	:				· · · · · · · · · · · · · · · · · · ·	
		Phone Number:			E-mail:			
	(4)	Assessor Parcell	Number:		Name:			
		Mailing Address	:					
		Phone Number:			E-mail:	-	6	
n						Use Additional Sheets	As Needed	
C.	Popula	ation:						
	(1)	Total Number of	f Residents:		2			
	(2) Total Number of		f Registered V	oters:	2			

No

	(1a)	County Genera	al Plan Designation:	N/A			
	(1b)	County Zoning Standard:		N/A			
	(2a)	Applicable Cit	ty General Plan Designation:	Single Family R	esidential		
	(2b)		ty Pre-zoning Standard: City Annexations)	N/A			
E. Existing (Special		ng Land Uses:	Single family resi	dential			
					-		
•	Develo	pment Plans:	y				
	(1a)	Territory Subje	ect to a Development Project?	Yes	No		
	(1b)	If Yes, Describ	e Project:				
			F.	viation was into a second			
	(1c)	If No, When Is	Development Anticipated?	xisting residence or	nsite.		
		No new	projects anticipate	d at this time.			
•	Physic	al Characteristi		-lana (000/			
	(1)	Describe Topography: Hilltop, flat to slopes of 30% +/-					
	(2)	Describe Any l	Natural Boundaries: None				
	(3)	Describe Soil C	Composition and Any Drainage Ba	sins: USDA Soil Type: M	illsholm Loam		
		Redwood	d Creek / Napa Rive	er drainage basins			
	(4)	Describe Veget	tation: Landscaping,	grassland, oaks an	d other		
		trees and bushes.					
		trees an	d bushes.				

Yes

(Check One)

A.	Plan	For	Providing	Services:
----	------	-----	------------------	-----------

(1)	Enumerate and Describe Services to Be Provided to the Affected Territory: Sewer service via the Napa Sanitation District. Existing main
	line is in Camilla Drive.
(2)	Level and Range of Services to Be Provided to the Affected Territory:
<i>L)</i>	Sewer service for residential use only.
(3)	Indication of When Services Can Feasibly Be Extended to the Affected Territory:
	Within one year of approval.
	•
(4)	Indication of Any Infrastructure Improvements Necessary to Extend Services to the Affected Territory:
	Sewer lateral to existing mainline in Camilla Drive.
(5)	Information On How Services to the Affected Territory Will Be Financed:
	Landowner will pay for all associated costs of connection
	and ongoing service.

	LIVIKU	JINIVIENTAL INFOR	MATION
Α.	Enviro	onmental Analysis (Cit	y annexations require pre-zoning.)
	(1) Lead Agency for Pro		
			Name
	(2)	Type of Environmen	tal Document Previously Prepared for Proposal:
		Environment	al Impact Report
		Negative Dec	claration/Mitigated Negative Declaration
		Categorical/S	tatutory Exemption:
		× None	Туре
		14one	
		Provide Copies of As	sociated Environmental Documents
T.	ADDIT	TONAL ENTROPEACE	TON.
VI.	ADDII	IONAL INFORMAT	IUN
	A	1.T1.C 1"	
Α.			ions Requested For Commission Consideration:
	None	9.	
		1	Use Additional Sheets As Needed
_	~		
В.			es or Persons to Receive Proposal Correspondence: ndowners or residents)
		Recipient Name:	Michael Muelrath, Applied Civil Engineering Incorporated
	(1)	•	2074 West Lincoln Avenue, Napa, CA 94558
		Mailing Address:	
		E-Mail:	mike@appliedcivil.com
	(2)	Recipient Name:	
		Mailing Address:	
		E-Mail:	
	(3)	Recipient Name:	
	(3)	_	
		Mailing Address:	

E-Mail:

VII. CERTIFICATION

Formation Commission of Napa County is relying on the accuracy of the information provided in my representations in order to process this application proposal.

Signature:

Printed Name:

Property Owner

I certify the information contained in this application is correct. I acknowledge and agree the Local Agency

Date:

Indemnification Agreement

Name	of Proposal (assigned by staff):	Camilla Drive No. 6 Annexation to NSD
Code o	l as a party in any litigation (included for Procedure 860 et seq.) or admissal, the applicant stew (re-	eal party in interest: the landowner) agree to
ingem	nify, hold harmless, and promptly	reimburse Napa LAFCO for:
1.	LAFCO, its agents, officers, atterproceeding brought against any coid, or annul the approval of document which accompanies it a deposit of funds to cover estimated party in interest agree that N counsel to defend it and conductinterest, and that such actions should be considered.	or other costs imposed upon or incurred by Napa orneys, and employees from any claim, action, or of them, the purpose of which is to attack, set aside this application or adoption of the environmental. The Napa LAFCO Executive Officer may require mated expenses of the litigation. Applicant and/or lapa LAFCO shall have the right to appoint its own t its own defense in the manner it deems in its bes all not relieve or limit Applicant's and/or real party anify and reimburse defense cost; and
2.	All reasonable expenses and atto LAFCO.	orney's fees in connection with the defense of Napa
attornout of	ey fees that may be asserted by ar	aclude, but is not limited to, expert witness fees on any person or entity, including the applicant, arising roval of this application. This indemnification is law.
Agend	cy Representative Signature	Principal Landowner Signature
Print 1	Name	Steve Hasty Print Name
Date		$\frac{3/24/2}{\text{Date}}$
Date		Date / //

Exhibit A

Camilla Drive No. 6

Annexation to the Napa Sanitation District

Geographic Description

All that certain real property situated in the Napa Rancho, City of Napa, State of California, described as follows:

Commencing at the northwest corner of the existing Camilla Drive No. 4 Annexation to the Napa Sanitation District recorded on April 4, 2006 as document 2006-0011556 in the Official Records County of Napa, said point being the true **Point of Beginning**. From the point of beginning:

Course I:

Thence, S11°18'E, 283.31 feet along said west line of the Camilla Drive No. 4 Annexation to the Napa Sanitation District to a point at the center of the Camilla Drive right of way;

Course 2:

Thence, leaving said west line along said right of way along a curve concave northerly with a radius of 350 feet, an arc length of 220.16' through a central angle of 36°2';

Course 3:

Thence, continuing along said right of way centerline along a reverse curve concave southerly with a radius of 325 feet, an arc length of 48.63 feet through a central angle of 8°34';

Course 4:

Thence, leaving said right of way centerline N16°20'E, 259.24 feet;

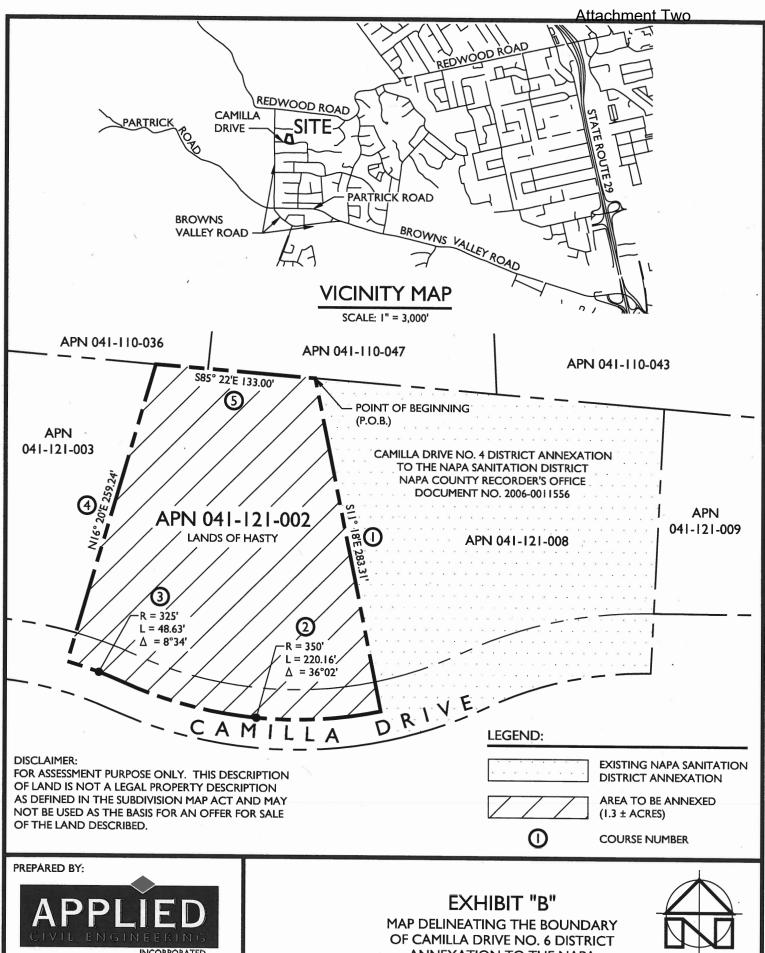
Course 5:

Thence, S85°22'E, 133.00 feet to the Point of Beginning,

Containing 1.3 acres of land more or less

Disclaimer:

For assessment purposes only. This description of land is not a legal property description as defined in the Subdivision Map Act and may not be used as the basis for an offer for sale of the land described.



JOB NO. 21-114

2074 West Lincoln Avenue Napa, CA 94558 (707) 320-4968 (707) 320-2395 Fax www.appliedcivil.com

ANNEXATION TO THE NAPA SANITATION DISTRICT

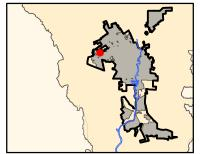


SCALE: I" = 80'

MARCH 2021

Camilla Drive No. 6 Attachment Three Annexation to the Napa Sanitation District













LAFCO of Napa County 1030 Seminary Street, Suite B Napa, California 94559 www.napa.lafco.ca.gov



Local Agency Formation Commission of Napa County Subdivision of the State of California

1030 Seminary Street, Suite B Napa, California 94559 Phone: (707) 259-8645 www.napa.lafco.ca.gov

We Manage Local Government Boundaries, Evaluate Municipal Services, and Protect Agriculture

Camilla Drive No. 6 Annexation to the Napa Sanitation District (NSD) Factors for Commission Determinations

California Government Code (G.C.) Sections 56668 and 56668.3 require the Commission to consider the following specific factors for a change of organization involving annexation to a special district. No single factor is determinative, and the intent is to provide a uniform baseline for LAFCOs to consider boundary changes in context with local policies.

(1) Population and population density; land area and land use; assessed valuation; topography, natural boundaries, and drainage basins; proximity to other populated areas; the likelihood of significant growth in the area, and in adjacent areas, during the next 10 years.

Total population within the affected territory is two. The affected territory is legally uninhabited given there are fewer than 12 registered voters.

The affected territory is approximately 1.1 acres in size, incorporated within the City of Napa's jurisdictional boundary, and lies within a residential area designated under the City of Napa General Plan as *Browns Valley*. The affected territory is currently developed with one single-family residence. The current assessment value of the affected territory totals \$1,039,983.¹

The affected territory is located within the *Napa River – Browns Valley, Redwood Creek* drainage basin. Soil within the affected territory is classified as Millsholm loam, with 15 to 30 percent slopes.

The affected territory has City General Plan land use designations of SFR-43 (*Single Family Residential*) and zoning standards of *RS-20* (*Residential, minimum lot size 20,000 sq. ft.*). The affected territory is currently developed with one single-family residence and could potentially be further built out to include up to one additional residential unit in the future.²

Adjacent lands on the all sides of the affected territory are within the City's jurisdictional boundary and are developed or have residential use designations in the General Plan.

¹¹ The assessed value of the affected territory is divided into land at \$477,543 and structural improvements at \$562,440.

At buildout, the projected resident population of the affected territory is 6 based on the California Department of Finance's population per household estimate of 2.73 for the City of Napa.

(2) The need for municipal services; the present cost and adequacy of municipal services and controls in the area; probable future needs for those services and controls; probable effect of the proposed incorporation, formation, annexation, or exclusion and of alternative courses of action on the cost and adequacy of services and controls in the area and adjacent areas.

Core municipal services already provided within the affected territory by the City include water, fire protection and emergency medical, and law enforcement. These services are provided at adequate levels for the existing single-family residence.

The need for additional municipal services for the affected territory includes the extension of public sewer from NSD to allow the existing residential unit to connect to public sewer instead of relying on private septic systems. If the proposal is approved, septic system setback requirements will be eliminated and therefore additional residential development can occur. The maximum buildout potential of the affected territory is two residential units with a projected population of 6 residents. This report analyzes the proposal with potential future buildout impacts in mind.

A review of estimated demands for municipal services within the affected territory indicates the City and NSD have sufficient capacities and controls to reasonably accommodate current and future needs. This statement is based on information collected and analyzed in the Commission's *Central County Region Municipal Service Review* adopted in 2014 and *Napa Countywide Water and Wastewater Municipal Service Review* adopted in 2020.³ No service deficiencies for the area were identified in the Municipal Service Reviews. Additional information regarding estimated service demands within the affected territory at buildout follows.

Water

The existing residential unit within the affected territory currently receives water service from the City. City zoning of RS-20 (Residential, minimum lot size 20,000 sq. ft.) could allow an additional residence in addition to the exiting residence. Therefore, annual potable water demands within the affected territory are projected at 0.17 acre-feet or 1,226,400 gallons. This amount is based on the City's current average daily water demands of 210 gallons per residence. The City has established adequate capacities and controls to accommodate these demands.

Fire Protection and Emergency Medical

The affected territory currently receives fire protection and emergency medical service from the City. If an additional residence is constructed, annual service calls within the affected territory are projected at 0.7 based on the City's ratio of 117.5 annual fire protection and emergency medical service calls per 1,000 residents over the last five completed years. The City has established adequate capacities and controls to accommodate these demands into the foreseeable future.

³ The *Central County Region Municipal Service Review* is available online at: https://www.napa.lafco.ca.gov/uploads/documents/MSR CentralCounty FinalReport 2014.pdf.

The Napa Countywide Water and Wastewater Municipal Service Review is available online at:

https://www.napa.lafco.ca.gov/uploads/documents/CountywideWaterWastewaterMSR ApprovedFinal 11-2-20.pdf.

⁴ The City Fire Department reports total annual fire protection and emergency medical service calls averaged 9,329.6 over the last five completed years.

Proposed Camilla Drive No. 6 Annexation to NSD: Factors for Commission Determinations

Attachment Four *Page 3 of 6*

Law Enforcement

The affected territory currently receives law enforcement service from the City. If an additional residence is constructed, annual service calls within the affected territory are projected at 4.8 based on the City's ratio of 799.5 annual law enforcement service calls per 1,000 residents over the last five completed years.⁵ The City has established adequate capacities and controls to accommodate these demands into the foreseeable future.

Sewer

The affected territory needs sewer service from NSD. Proposal approval would result in new immediate sewer flows totaling approximately 150 gallons per day within the affected territory. This amount is based on NSD's design standard of 150 gallons per day per residence. If an additional home is constructed, the affected territory would result in sewer flows totaling approximately 300 gallons per day. NSD has established adequate capacities and controls to accommodate these immediate and potential buildout demands into the foreseeable future.

(3) The effect of the proposed action and of alternative actions, on adjacent areas, on mutual social and economic interests, and on local governmental structure.

The proposal would recognize and strengthen existing social and economic ties between NSD and the affected territory. These ties were initially established in 1975 when the Commission included the affected territory in NSD's SOI, marking an expectation the site would require public sewer from the District as the region's sole service provider.

(4) The conformity of the proposal and its anticipated effects with both the adopted commission policies on providing planned, orderly, efficient patterns of urban development, and the policies and priorities set forth in G.C. Section 56377.

The proposal is consistent with the Commission's adopted policies based on the affected territory's urban land use designation and consistency with NSD's SOI. Further, the affected territory does not qualify as "open-space" under LAFCO law and therefore does not conflict with G.C. Section 56377.⁶ Proposal approval would be consistent with planned, orderly, efficient patterns of urban development.

(5) The effect of the proposal on maintaining the physical and economic integrity of agricultural lands, as defined by G.C. Section 56016.

The proposal will not have an adverse effect on agricultural lands. The affected territory is located within the City of Napa Rural Urban Limit Line (RUL) and jurisdictional boundary.

⁵ The City Police Department reports total annual law enforcement service calls averaged 63,459.6 over the last five completed years.

⁶ The affected is not devoted to an open-space use under the City General Plan.

Proposed Camilla Drive No. 6 Annexation to NSD: Factors for Commission Determinations

Attachment Four *Page* **4** *of* **6**

(6) The definiteness and certainty of the boundaries of the territory, the nonconformance of proposed boundaries with lines of assessment or ownership, the creation of islands or corridors of unincorporated territory, and other similar matters affecting the proposed boundaries.

The affected territory includes all of the property identified by the County of Napa Assessor's Office as 041-121-002. The applicant has submitted a draft map and geographic description of the affected territory that are undergoing review by the County Surveyor to ensure conformance with the requirements of the State Board of Equalization. Approval of the proposal would have no impact with respect to unincorporated islands or corridors of unincorporated territory given the affected territory is located entirely within the City of Napa.

(7) Consistency with a regional transportation plan adopted pursuant to G.C. Section *65080*.

The Metropolitan Transportation Commission's regional transportation plan (RTP), *Plan* Bay Area 2040, was updated in 2017 and outlines specific goals and objectives to direct public transportation infrastructure in the Bay Area through 2040. No specific projects are included in the RTP involving the affected territory. Accordingly, the proposal impact is neutral with respect to the RTP.

(8) Consistency with the city or county general and specific plans.

Approval of the proposal would allow for public sewer service to be provided to the affected territory to serve existing and future planned uses. The availability and provision of this municipal service is consistent with the City's General Plan land use designation and zoning assignment for the affected territory, both of which contemplate single-family residential development.

(9) The sphere of influence of any local agency affected by the proposal.

The affected territory is located entirely within NSD's SOI, which was comprehensively updated by the Commission in October 2015.

(10) The comments of any affected local agency or other public agency.

Staff provided notice of the proposal to all affected agencies, transportation agencies, and school districts inviting comments as required under G.C. Section 56658. No comments were received.

⁷ Plan Bay Area 2040 is a long-range integrated transportation and land-use/housing strategy through 2040 for the San Francisco Bay Area. Plan Bay Area 2040 includes the region's Sustainable Communities Strategy and the 2040 Regional Transportation Plan.

(11) The ability of the newly formed or receiving entity to provide the services which are the subject of the application to the area, including the sufficiency of revenues for those services following the proposed boundary change.

Information collected and analyzed as part of the Commission's Napa Countywide Water and Wastewater Municipal Service Review adopted in 2020 concluded NSD has developed overall adequate financial resources and controls relative to current and projected service commitments. This includes regularly reviewing and amending, as needed, NSD's two principal rates and fees to ensure the sewer system remains solvent and sufficiently capitalized to accommodate future demands: (a) capacity charge for new connections and (b) annual service charge. The capacity charge is currently \$9,959 and serves as NSD's buyin charge for new customers to contribute their fair share for existing and future facilities necessary to receive sewer service. The annual service charge for a single-family unit is currently \$738.60 and is intended to proportionally recover NSD's ongoing maintenance and operation expenses. The Napa Countywide Water and Wastewater Municipal Service Review adopted in 2020 is relied upon and sufficient for this annexation proposal regarding the plan for services required by G.C. Section 56653.

(12) Timely availability of water supplies adequate for projected needs as specified in G.C. Section 65352.5.

The potential future buildout of the affected territory would result in annual water demands for the City totaling approximately 0.17 acre-feet or 420 gallons. This amount is based on current average water demands within the City of approximately 210 gallons per day per residence. The City's water supplies are generated from three sources: (1) Lake Hennessey; (2) Milliken Reservoir; and (3) State Water Project. Total supplies vary according to hydrologic conditions. A table depicting the City's existing water service demands relative to supplies follows. As reflected in the following table, adequate water supplies exist for the projected needs of the City, including any planned future development of the affected territory.

Baseline (Amounts in Acre-Feet)					
Category	Normal Year	Multiple Dry	Single Dry		
Annual Supply	39,410	26,870	18,840		
Annual Demand	12,015	12,015	12,015		
Total Surplus	27,395	14,855	6,825		

(13) The extent to which the proposal will affect a city or cities and the county in achieving their respective fair shares of the regional housing needs as determined by the appropriate council of governments.

Approval of the proposal would be neutral with respect to achieving its fair share of the regional housing needs since the affected territory is developed with the possible addition of one single family residence.⁸

A recent report with information on local regional housing needs allocations is available online at: https://www.napa.lafco.ca.gov/uploads/documents/8-3-20 6c Housing-GeneralPlans.pdf.

Proposed Camilla Drive No. 6 Annexation to NSD: Factors for Commission Determinations

Proposed Camilla Drive No. 6 Annexation to NSD: Factors for Commission Determinations *Page* **6** *of* **6**

(14) Any information or comments from the landowner or owners, voters, or residents of the affected territory.

The landowners of the affected territory are the petitioners seeking annexation. No additional information or comments were submitted.

(15) Any information relating to existing land use designations.

The affected territory has a designation within the City General Plan of SFR-43 (Single Family Residential) and a zoning standard of RS-20 (Residential, minimum lot size 20,000 sq. ft.). The affected territory is currently developed with one single-family residence. The proposed annexation to NSD is consistent with these existing land use designations.

(16) The extent to which the proposal will promote environmental justice. As used in this subdivision, "environmental justice" means the fair treatment and meaningful involvement of people of all races, cultures, incomes, and national origins, with respect to the location of public facilities and the provision of public services, to ensure a healthy environment for all people such that the effects of pollution are not disproportionately borne by any particular populations or communities.

There is no documentation or evidence suggesting the proposal will have any implication for environmental justice in Napa County.

(17) Information contained in a local hazard mitigation plan, information contained in a safety element of a general plan, and any maps that identify land as a very high fire hazard zone pursuant to Section 51178 or maps that identify land determined to be in a state responsibility area pursuant to Section 4102 of the Public Resources Code, if it is determined that such information is relevant to the area that is the subject of the proposal.

There is no documentation or evidence suggesting a local hazard mitigation plan or safety element of a general plan is relevant to the proposed annexation to NSD. Further, the affected territory is not located in a high fire hazard zone or a state responsibility area.

(18) For annexations involving special districts, whether the proposed action will be for the interest of the landowners or present or future inhabitants within the district and within the territory proposed to be annexed to the district.

Proposal approval would benefit current and future landowners and residents within the affected territory by providing permanent access to public sewer service. Public sewer service eliminates the need for septic systems in an area in which any failings could pose a public health and safety threat for immediate and adjacent residents.